

Lower Sonoran Field Office



Travel Management

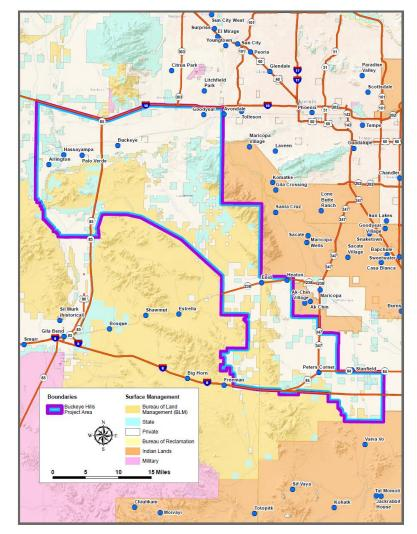
Buckeye Hills / Rainbow Valley Area

Complete

- Public meetings held
- Route Evaluations
- Develop Draft Environmental Assessment

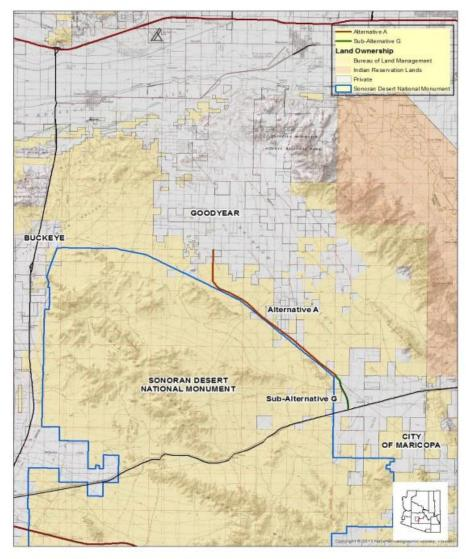
Next Steps

- Develop Final Environmental Assessment
- Issue decision
- Implement plan



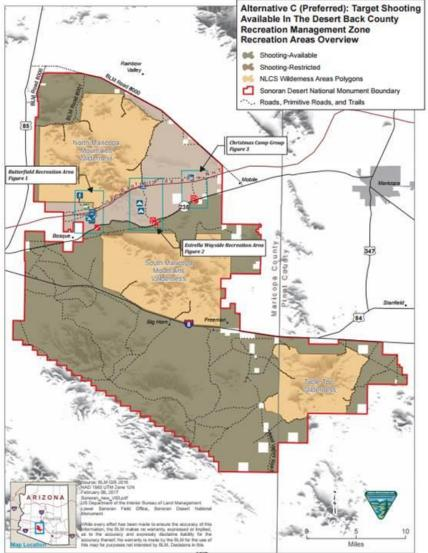
Sonoran Valley Parkway Project

- Briefing the FEIS to DOI
 - Federal Registry Notice (FRN)
- Publish FRN for public review
- Issue a Record of Decision



Sonoran Desert National Monument

- Completing the Land Health Evaluation and Compatibility Analysis to satisfy the US District Court decision
- MCDOT MC238 Corridor Improvement Study
- Juan Bautista de Anza Recreation Management Zone Recreation Plan
 - Butterfield Recreation Area
 - Estrella Recreation Area
 - Christmas Camp



Sonoran Desert National Monument Butterfield Recreation Area



Sonoran Desert National Monument Estrella Recreation Area



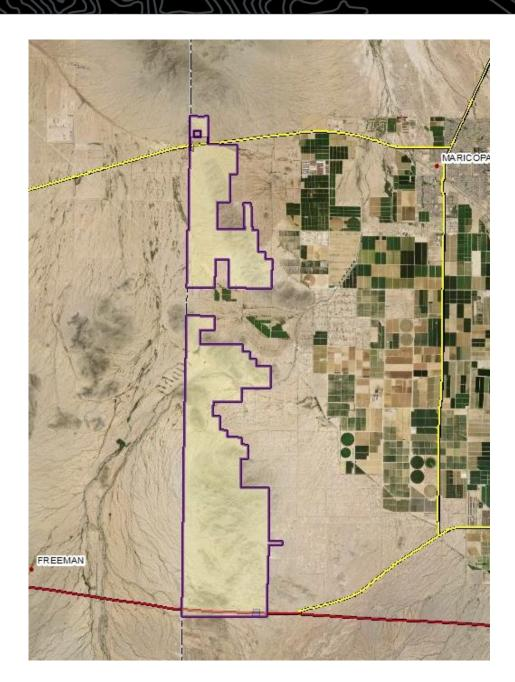
Sonoran Desert National Monument Christmas Camp



U.S. Department of the Interior Bureau of Land Management

Pinal County Palo Verde Project

- Received and application
- Currently reviewing compatibility with Lower Sonoran Resource Management Plan



Phoenix District Office - Points of Contact

Mr. Leon Thomas, *District Manager* Phoenix District Office 623-580-5600

Edward Kender, *Field Manager* Lower Sonoran Field Office Phoenix District 623-580-5616

Wayne Monger, Sonoran Desert Monument Manager Lower Sonoran Field Office Phoenix District 623-580-5683

Mariela Castaneda, *Public Affairs Specialist* Phoenix District Office 623-580-5520



Questions

