

# City of Maricopa Housing Plan - UPDATE

April 24, 2018 Council Meeting



# Background

- Atria Planning LLC hired to conduct a Housing Needs Assessment and Housing Plan for the City of Maricopa in January 2017
- Purpose: To plan for growth that meets the needs of current and future residents, assesses market conditions, and strategizes for sustainable development that enhances the community and increases economic competitiveness
- Extensive data analysis, community meetings, and working sessions with the Housing Committee
- Since last meeting; Implementation Steps, Design Charrette, Tableau public data
- Completion May 2018; next steps <u>Implementation</u>

### Housing Needs Assessment - Complete

**Housing Diversity** 

Housing that enhances Maricopa



## Vision & Goals - Complete

Key outcomes: housing for all; housing that supports economic growth and sustainability; housing that is beautiful, community-oriented, and enhances the desirability of Maricopa as a place to live



# Strategies - Complete

Diverse housing types including a variety of apartments and townhomes that can support walkability, neighborhood shopping and restaurants, and a town center



# Implementation Plan and Final Housing Plan - Underway

Selection of priority sites; first Design Charrette with WRT; web-based data tool for future planning; outreach to state housing agencies, developers, and housing advocates



# Design Charrette for City Center, March 2017 (one of many)

Purpose: To start the vision process in translating a plan into reality

- WRT architecture and design firm based in San Francisco and Philadelphia
- City Center site due to 100+ city-owned acres
- 36 city residents worked with designers to discuss what a town center can look like, feel like, and amenities it can offer

#### MARICOPA CITY CENTER OPEN HOUSE & COMMUNITY WORKSHOP • MARCH 15TH, 2018

### PRECEDENT CITY CENTERS

#### DOWNTOWN ABACOA, FLORIDA

#### ABACDA MASTER PLANNED COMMUNITY, JUPITER, FLORIDA

WEAT Reace is a 2.055 som, marter planned, minelples of Traditional Heighborhood Development (TNDE When assembly recreat and assets. fully built. Moose will be home to 6,073 residences, over 3 million square fast of promountal opace, and institutional? towards/bacradional anators.

WWW. Missess is referent to Wartenga City Dertor the to its sea, community being foot around the concepts and princip diserse booking stock, token-use senter, and incorporation of

#### OUICK FACTS .....

MIN: 1997

1.055 Acues

LAND USES: 1,000,000 11 COMMERCIAL SPACE LATI LEMENCES

ENTEURADMINENT


COUR + CUEDAWAYS

PROGRAMMENG:









#### VERRADO MAIN STREET, ARIZONA

#### VERRADO MASTER PLANNED COMMUNETY, BUCKEYE, AREZONA

WMIT: Vertado is a master-planted community with new WMT: Vertado is relevant to Markegas Dity Center due to beusing, a walkable Main Street, 5 new actions and 75 into location in the Phoenic motinguistics area and its action. neighborhood parks, is casted 25 miles west of downtown senior community (Michael at Rentado), Pleases, When fully built, Vorvide will contain over 14,800.

#### OUICK FACTS

1.100 ACES

LAND THE BEGIONAL BOSTTAL COMMERCEAL SPACE COLF, MIXING TRABLE









#### VERRADO MAIN STREET.





#### MARICOPA CITY CENTER OPEN HOUSE & COMMUNITY WORKSHOP • MARCH 15TH, 2018


### DESIGN ELEMENTS

#### **PLACE MAKING**

#### GREEN AREAS
































DENSITY

FLOOR AREA RATIO (FAR)
WAS IN The site information that they are of a foreign and the same of the information of the WAT DOOR THE MATTER? He larger a beliefug the inglan too IAM number is, When the already











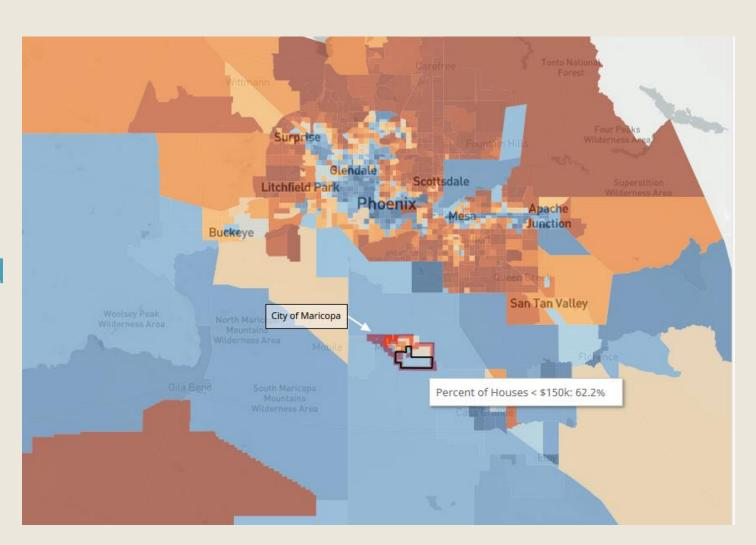
DWELLING UNITS PER ACRE (DU/ACRE)

WMIT IN 189 A corner way to phase the the number of parking science regulard in a disologues is, thru to assorby polarizated by the host of unit, or filter seria. WAT DOCK THE MATTER'S Purpley multiplications a large office or the case and interesty of required parking in sent abrelonments. The finglish the multiplice, this many cooling required.



# Tableau Dashboard for Public Use

- Demographics
- Housing Information
- **■** Economic Data
- City will own and can add features over time
- Accessible to students, non-profit organizations, and city departments



# **Next Steps**

#### Part 1



ATRIA PLANNING LLC
CONTACT INFORMATION:
REBECCA ROTHENBERG, PRINCIPAL
rrothenberg@atriaplanning.com
504.875.6012
www.atriaplanning.com