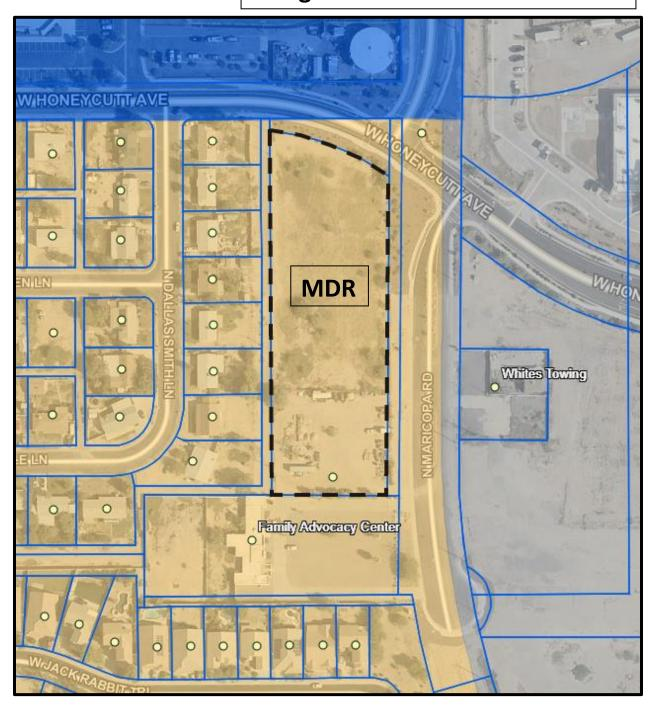
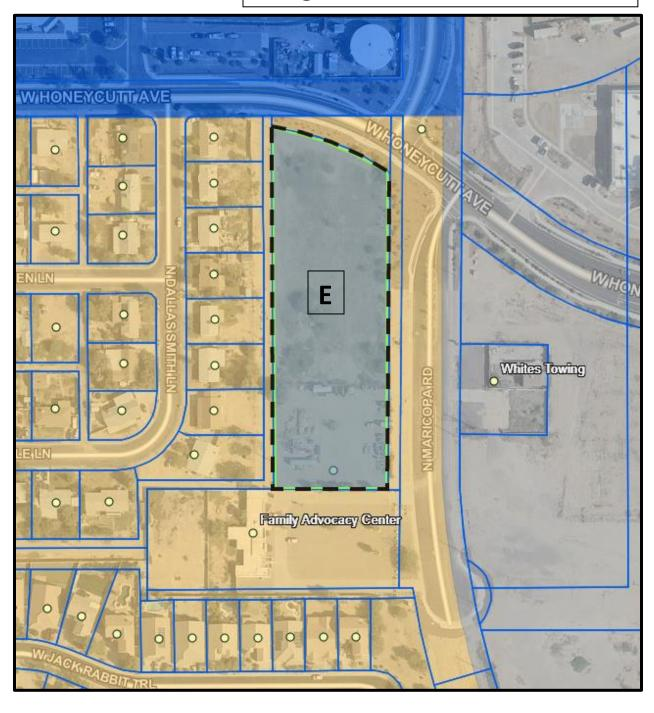


## **Current Future Land Use Map Designation**



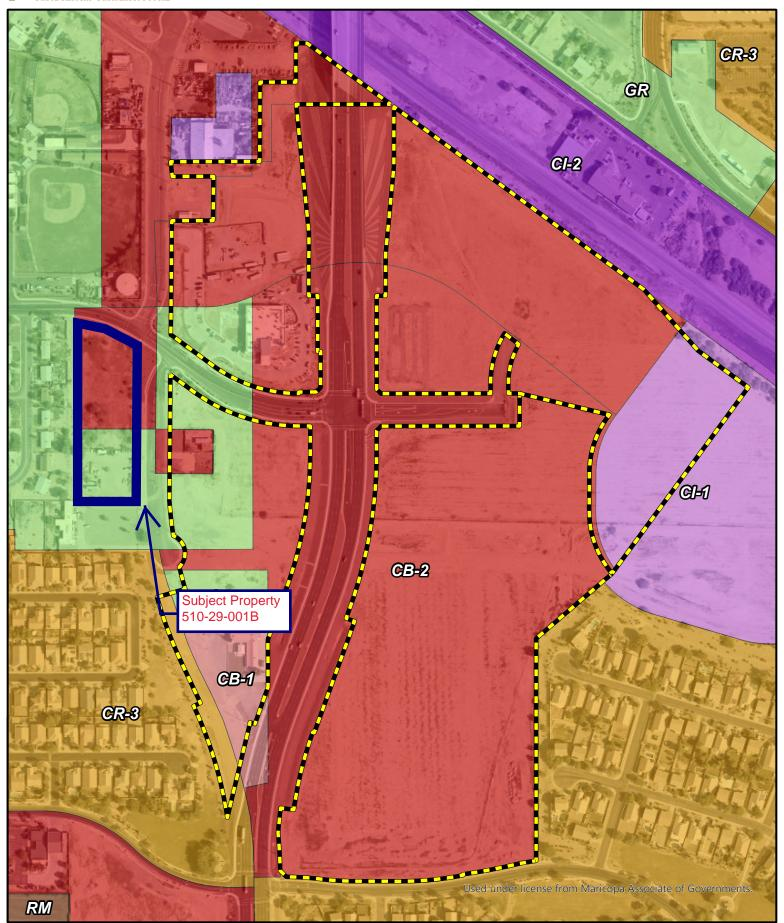


## **Proposed Future Land Use Map Designation**





## **Current Zoning**

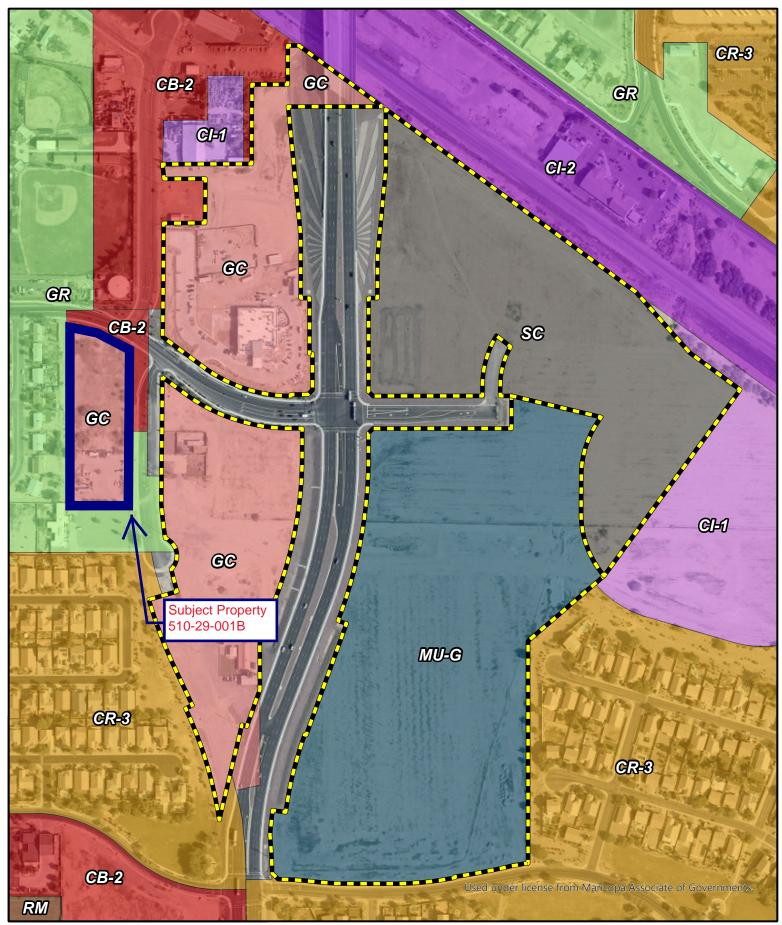




formation shown on this map is for general reference and should be verified using recorded documents. It should not be used to replace a site survey.



## **Proposed Zoning**





nformation shown on this map is for general reference and should be verified using recorded documents. It should not be used to replace a site survey.