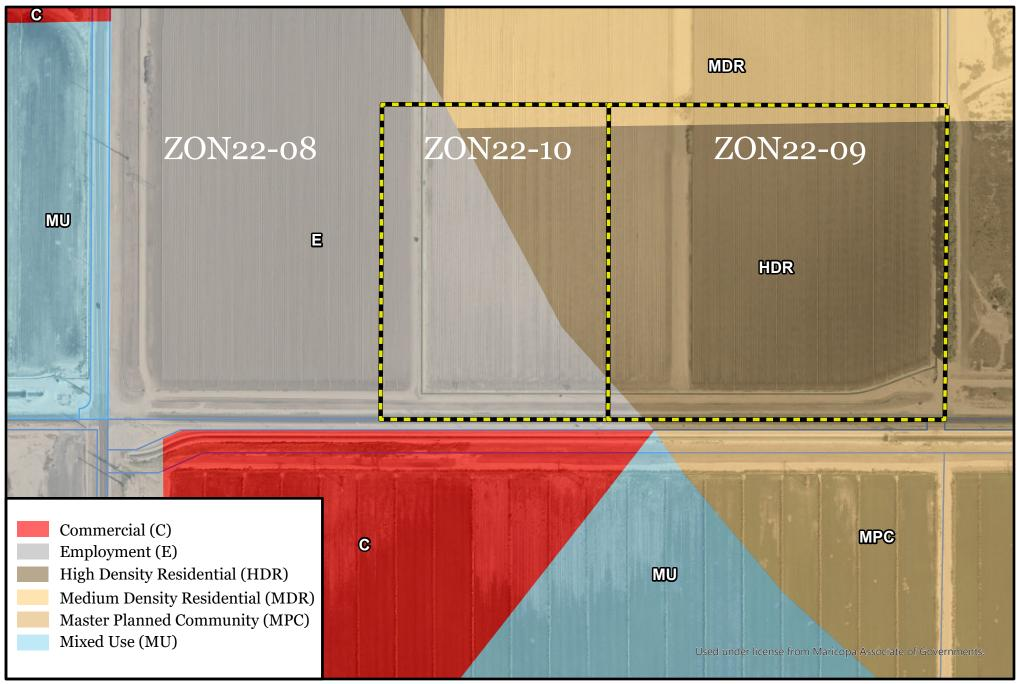


Current General Plan Future Land Use



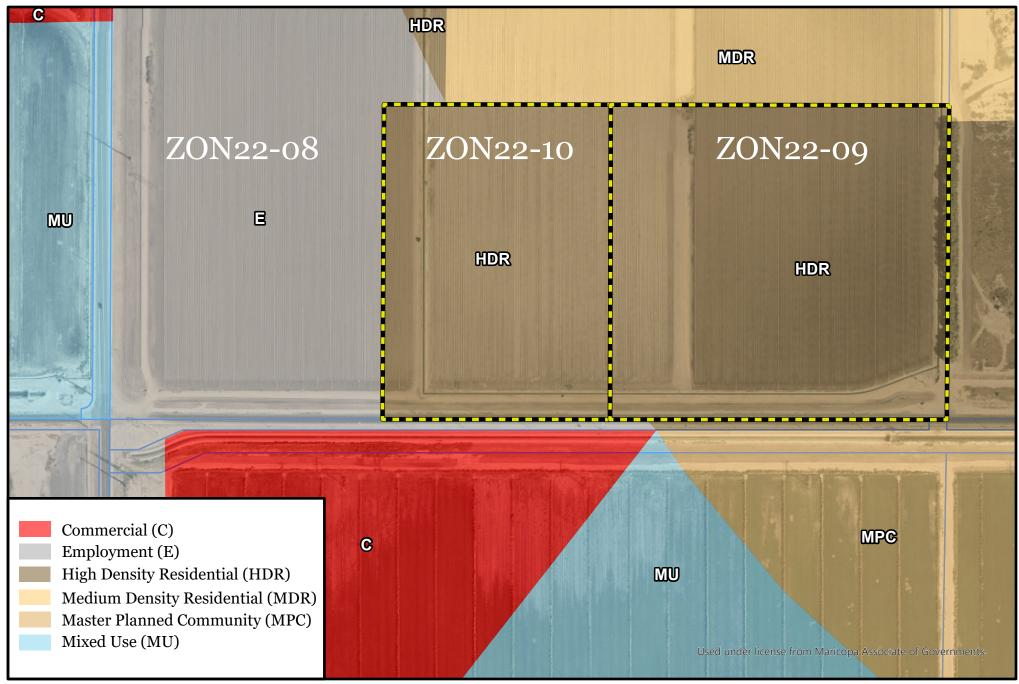
Information shown on this map is for general reference and should be verified using recorded documents. It should not be used to replace a site survey.

10/31/2022 11" x 8.5"





Proposed General Plan Future Land Use



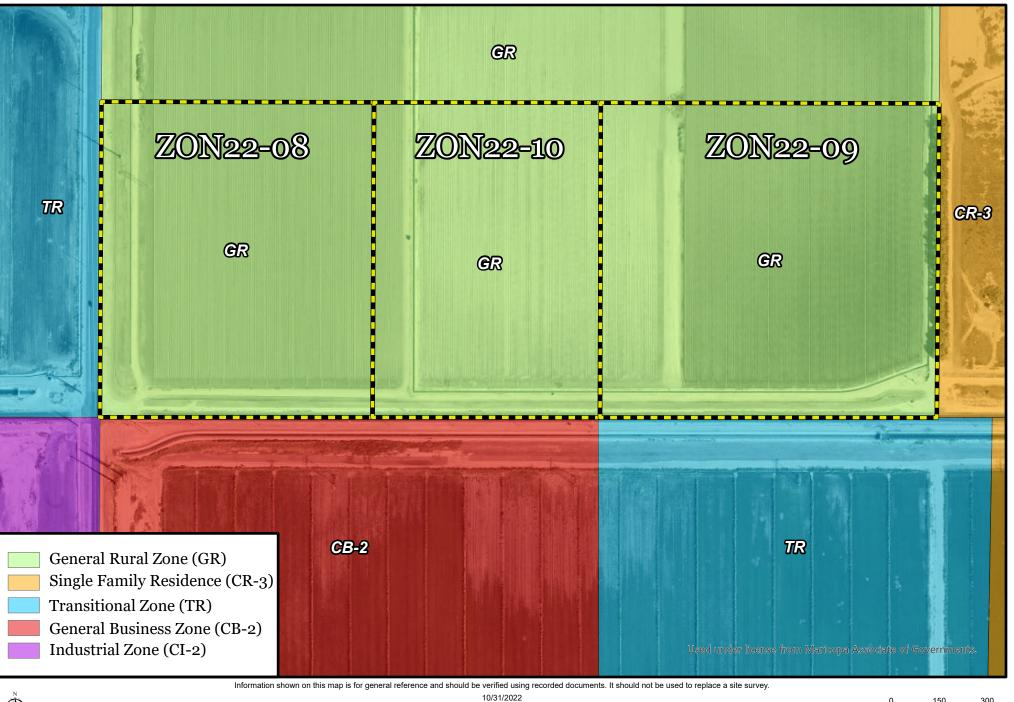
Information shown on this map is for general reference and should be verified using recorded documents. It should not be used to replace a site survey.

10/31/2022 11" x 8.5"





Current Zoning



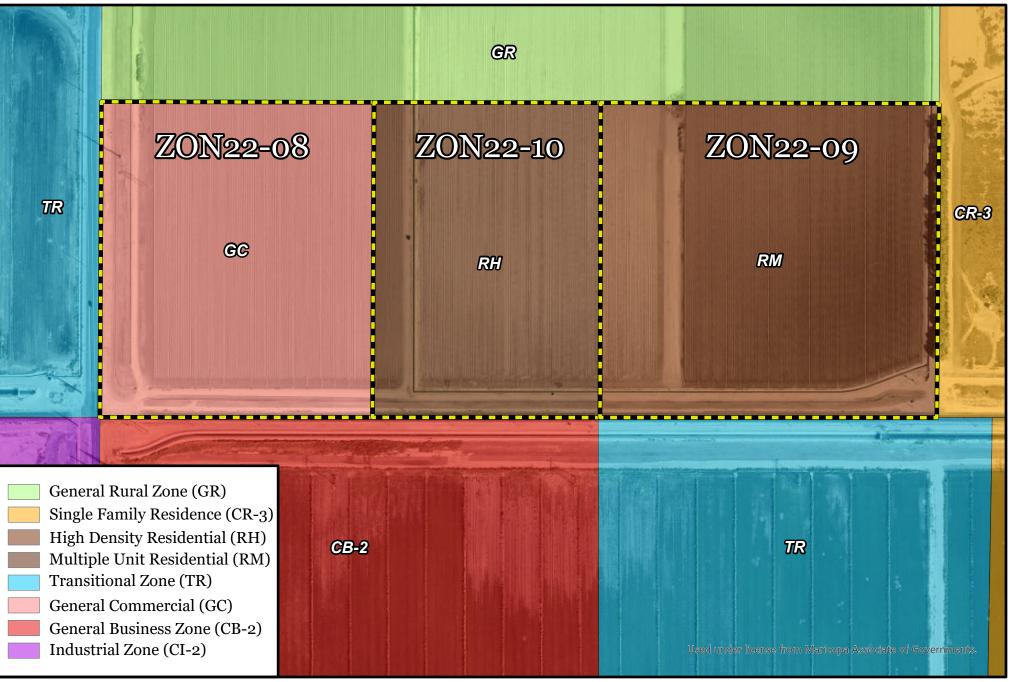
11" x 8.5"

150 Feet 1 inch = 300 Feet

300



Proposed Zoning



Information shown on this map is for general reference and should be verified using recorded documents. It should not be used to replace a site survey. 10/31/2022



1 inch = 300 Feet