Agenda Item: 5.1

Maricopa Field House Copper Sky Planning Commission Update DRP25-03

Presented by: Derek Scheerer





Site Information:

Applicant:

Regis Reed, of City of Maricopa Capital Projects Department

Location:

Southwest corner of W. Bowlin Rd. and N. Greythorn Blvd.

Project Area:

Approximately 4.9 +/- acres

Proposal:

Review of site, floor, landscape, elevation, and photometric plans for a field house facility.

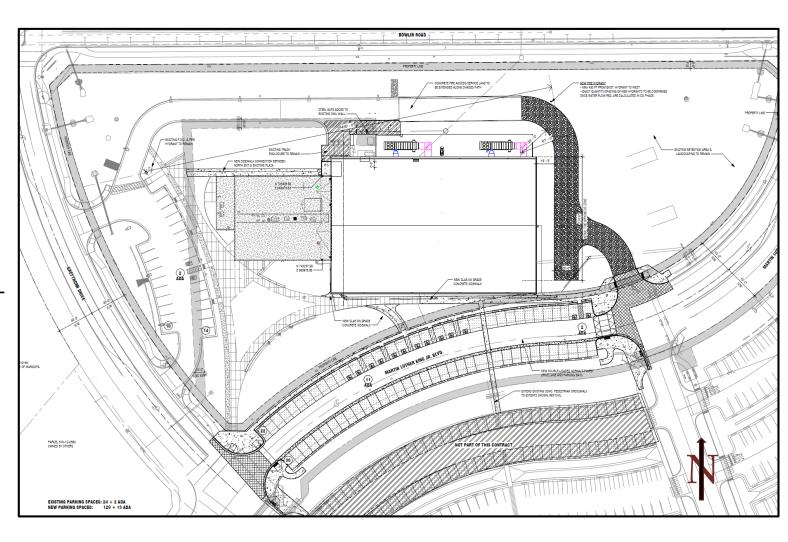
Vicinity Map



Field House:

- Access from N. Greythorn Dr. and W. Martin Luther King Jr. Blvd.
- Conversion of the existing Police Substation
 - Creation of Lobby, Storage, Office, and flex spaces
 - Creation of men's and women's bathrooms
- Construction of an approx. 30,000 sq. ft. multipurpose field house
- Construction of seventy-one (71) parking spaces.

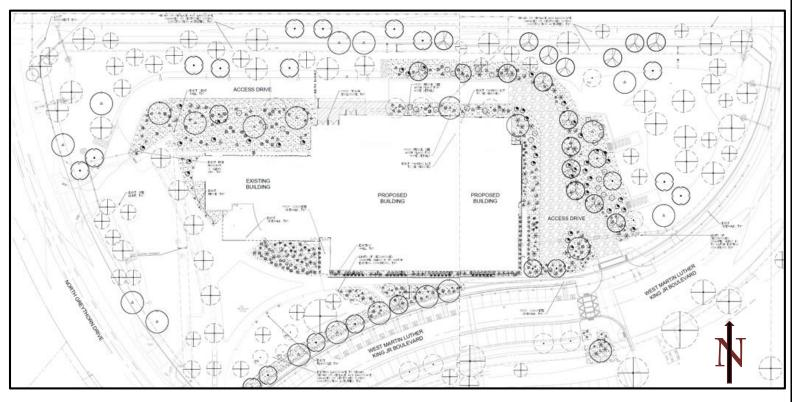
Site Plan



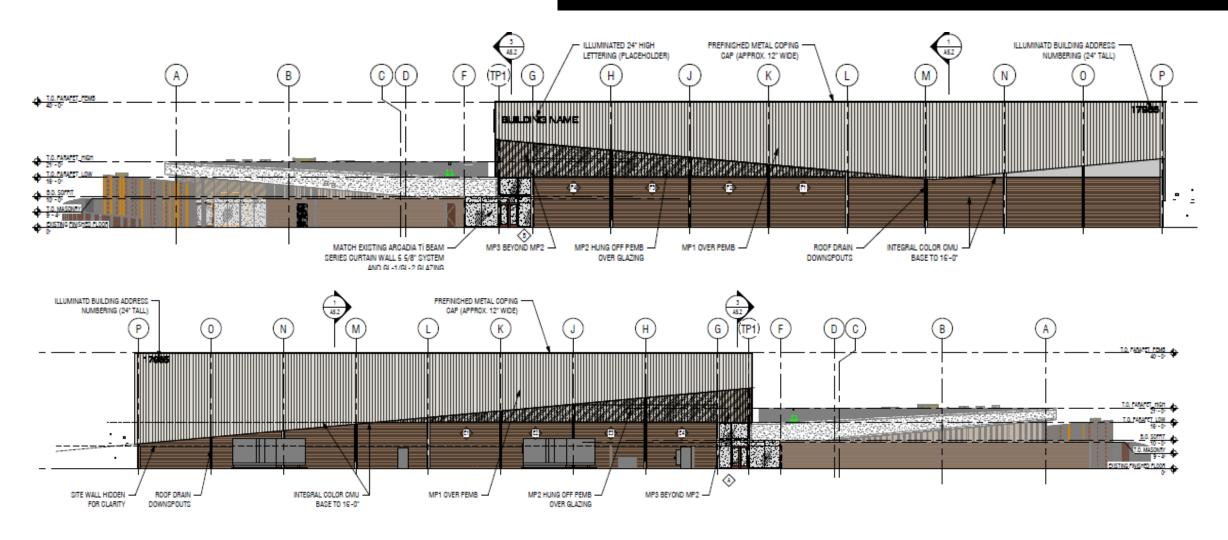
Landscape Plan

Field House:

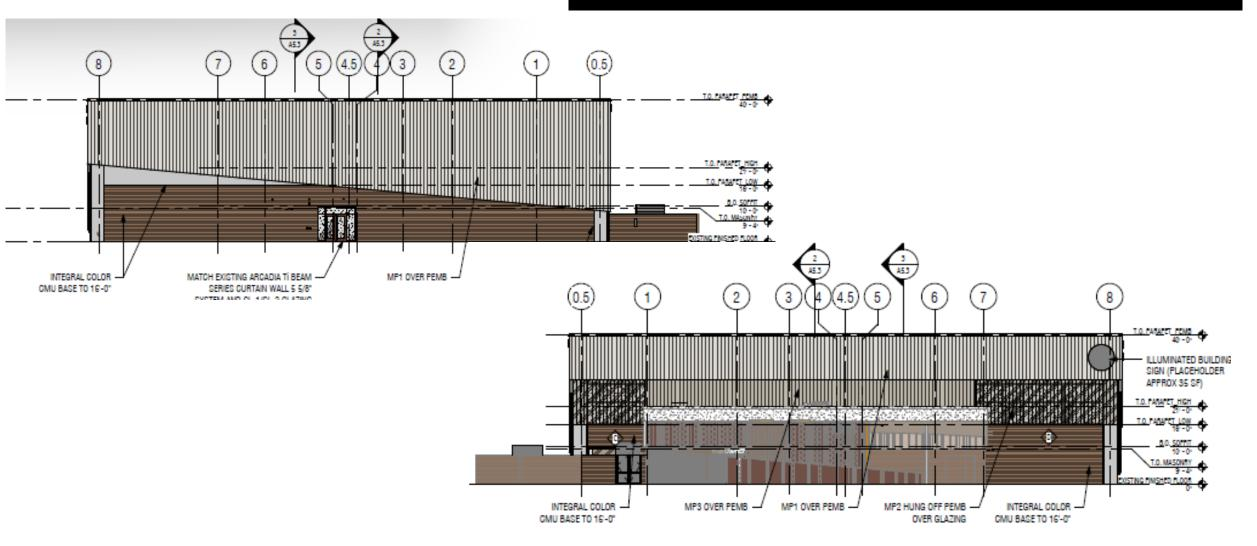
- Access from N. Greythorn Dr. and W. Martin Luther King Jr. Blvd.
- Conversion of the existing Police Substation
 - Creation of Lobby, Storage, Office, and flex spaces
 - Creation of men's and women's bathrooms
- Construction of an approx. 30,000 sq. ft. multi-purpose field house
- Construction of seventy-one (71) parking spaces.



Architectural Elevations and Renderings



Architectural Elevations and Renderings



Staff Analysis:

Conformance with the Zoning Ordinance:

- The proposal is appropriate to the function of the site and is integrated with existing and future development in the area.
- The elevations and color combinations appear well integrated and complementary.
- The proposal will meet all requirements outlined in the Zoning Ordinance prior to approval.

Public Outreach:

- March 26, 2025 Notification letters sent to property owners within 600'
- March 27, 2025 Sign Posted on site
- April 14, 2025 Planning Commission meeting
- Staff has received one (1) comment in opposition from the public on the DRP application.

Agenda Item: 5.2

Questions



